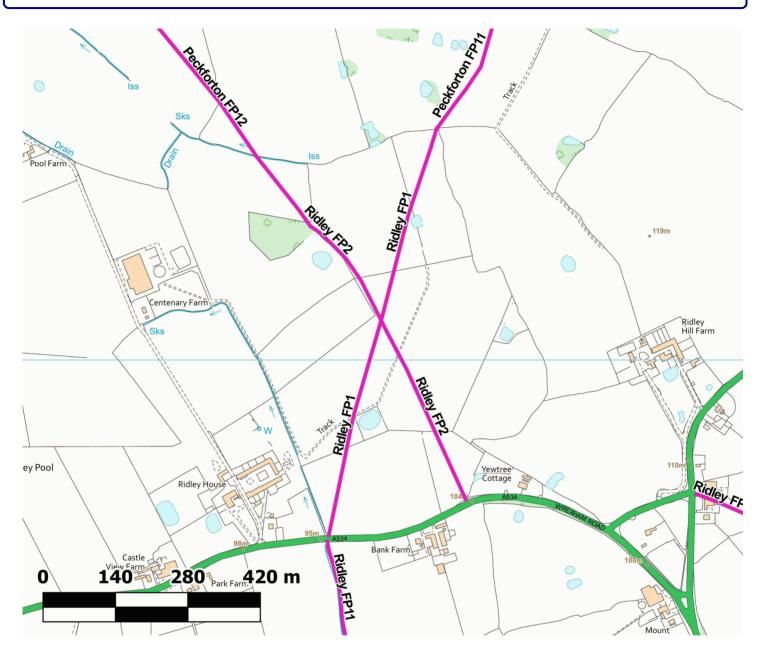
Cheshire East
Council

Public Rights of Way, 2nd FIr, Old Bldg, Municipal Buildings, Earle Street, Crewe, Cheshire, CW1 2BJ 01270 686029

Path Map Report



Scale: 1:5,800

Reproduced from an Ordnance Survey map with the permission of the Controller of HMSO © Crown Copyright. 2021

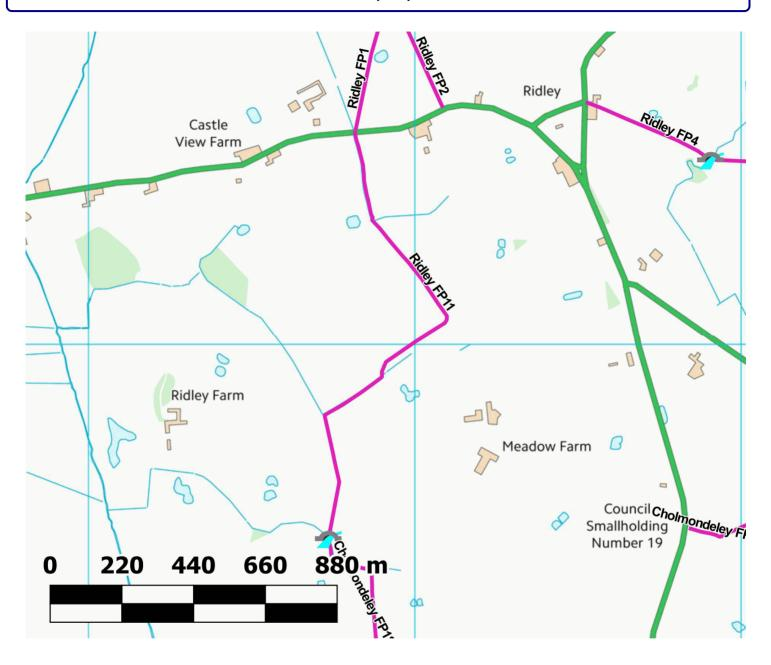
Admin Group	Crewe and Nantwich
-------------	--------------------

Admin AreaRidleyPath Code254/FP1StatusFootpathLength (m):812.70



Public Rights of Way, 2nd Flr, Old Bldg, Municipal Buildings, Earle Street, Crewe, Cheshire, CW1 2BJ 01270 686029

Path Map Report



Scale: 1:9,200

Reproduced from an Ordnance Survey map with the permission of the Controller of HMSO © Crown Copyright. 2021

Admin Group Crewe and Nantwich

Admin Area Ridley

 Path Code
 254/FP11

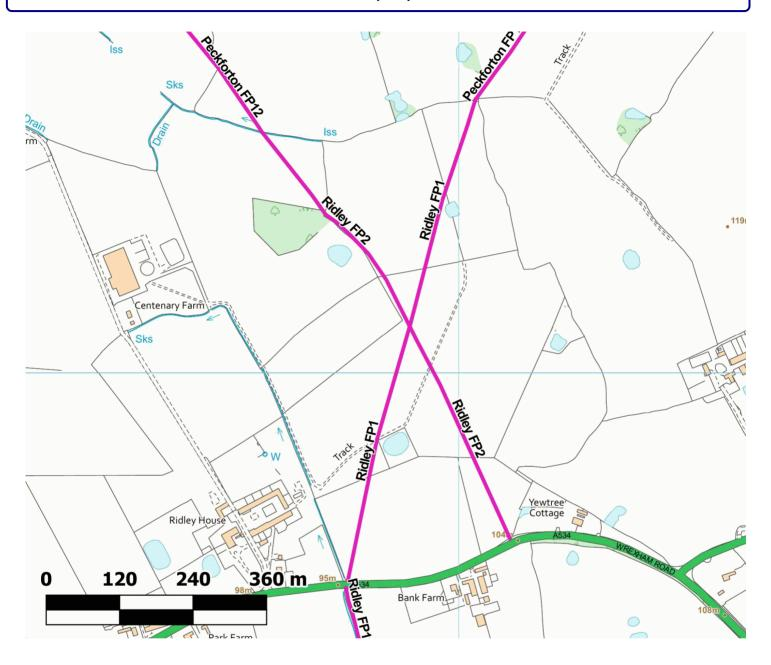
 Status
 Footpath

 Length (m):
 1,531.02

Cheshire East
Council

Public Rights of Way, 2nd FIr, Old Bldg, Municipal Buildings, Earle Street, Crewe, Cheshire, CW1 2BJ 01270 686029

Path Map Report



Scale: 1:4,900

Reproduced from an Ordnance Survey map with the permission of the Controller of HMSO © Crown Copyright. 2021

Admin Group Crewe and Nantwich

Admin AreaRidleyPath Code254/FP2StatusFootpathLength (m):784.90



Public Rights of Way, 2nd Flr, Old Bldg, Municipal Buildings, Earle Street, Crewe, Cheshire, CW1 2BJ 01270 686029

Path Map Report



Scale: 1:2,000

Reproduced from an Ordnance Survey map with the permission of the Controller of HMSO © Crown Copyright. 2021

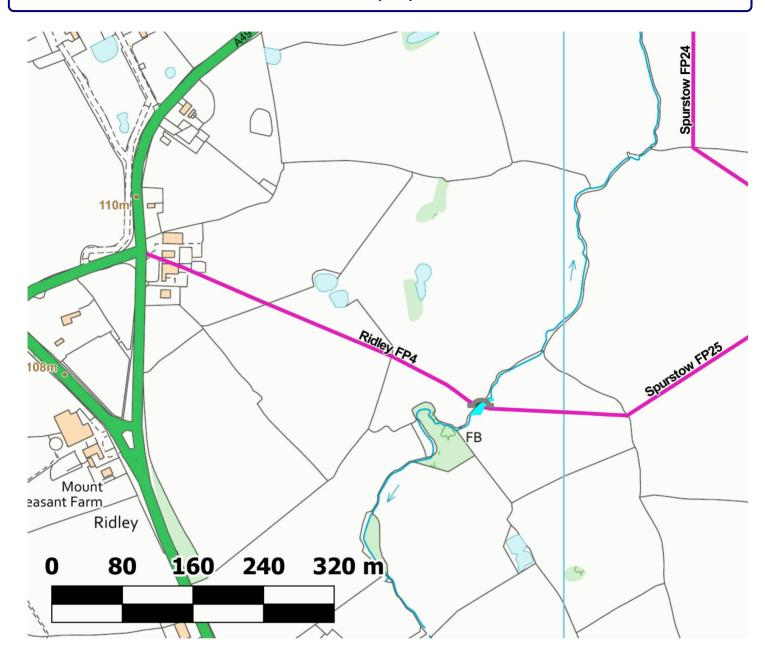
Admin Group Crewe and Nantwich

Admin AreaRidleyPath Code254/FP3StatusFootpathLength (m):347.80



Public Rights of Way, 2nd FIr, Old Bldg, Municipal Buildings, Earle Street, Crewe, Cheshire, CW1 2BJ 01270 686029

Path Map Report



Scale: 1:3,400

Reproduced from an Ordnance Survey map with the permission of the Controller of HMSO © Crown Copyright. 2021

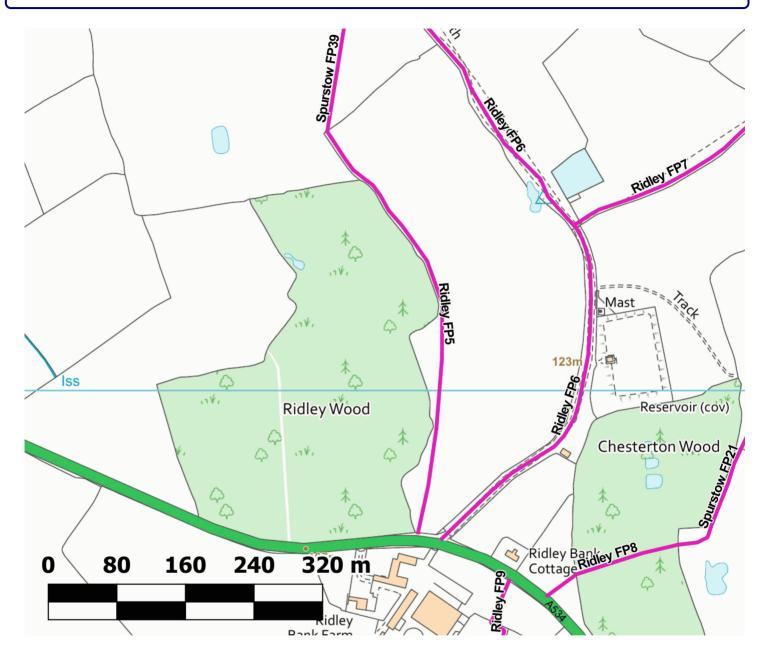
Admin Group Crewe and Nantwich

Admin AreaRidleyPath Code254/FP4StatusFootpathLength (m):581.62



Public Rights of Way, 2nd FIr, Old Bldg, Municipal Buildings, Earle Street, Crewe, Cheshire, CW1 2BJ 01270 686029

Path Map Report



Scale: 1:3,500

Reproduced from an Ordnance Survey map with the permission of the Controller of HMSO © Crown Copyright. 2021

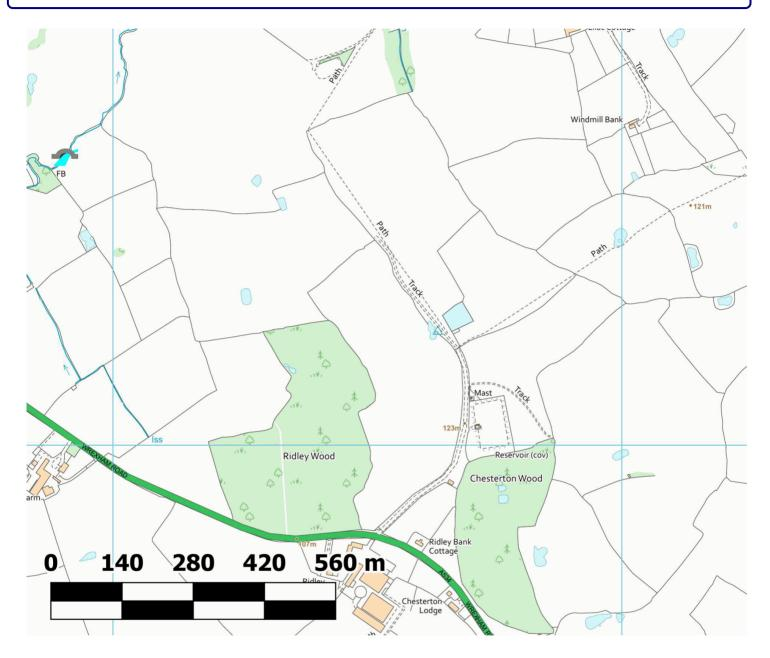
Admin Group Crewe and Nantwich

Admin AreaRidleyPath Code254/FP5StatusFootpathLength (m):513.77



Public Rights of Way, 2nd Flr, Old Bldg, Municipal Buildings, Earle Street, Crewe, Cheshire, CW1 2BJ 01270 686029

Path Map Report



Scale: 1:5,900

Reproduced from an Ordnance Survey map with the permission of the Controller of HMSO © Crown Copyright. 2021

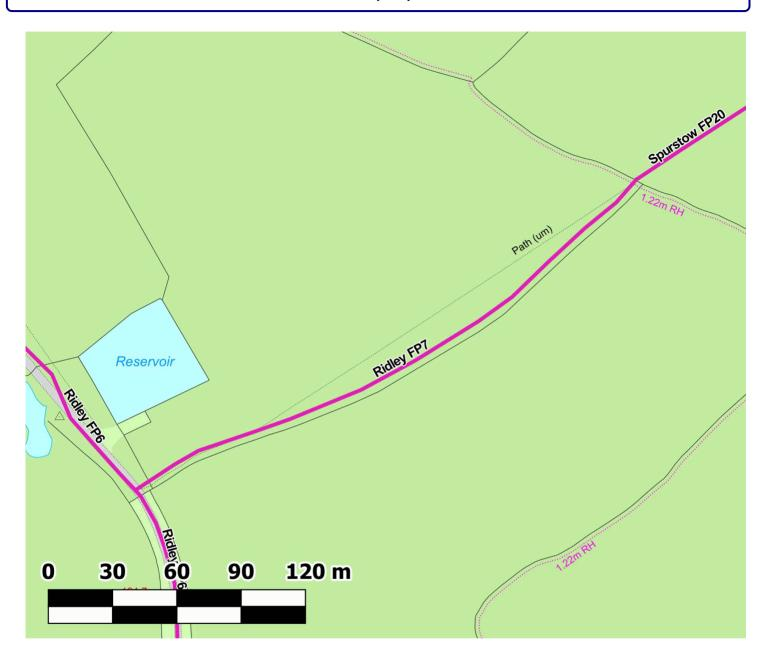
<u>Admin Group</u> Crewe and Nantwich

Admin AreaRidleyPath Code254/FP6StatusFootpathLength (m):964.66



Public Rights of Way, 2nd Flr, Old Bldg, Municipal Buildings, Earle Street, Crewe, Cheshire, CW1 2BJ 01270 686029

Path Map Report



Scale: 1:1,400

Reproduced from an Ordnance Survey map with the permission of the Controller of HMSO © Crown Copyright. 2021

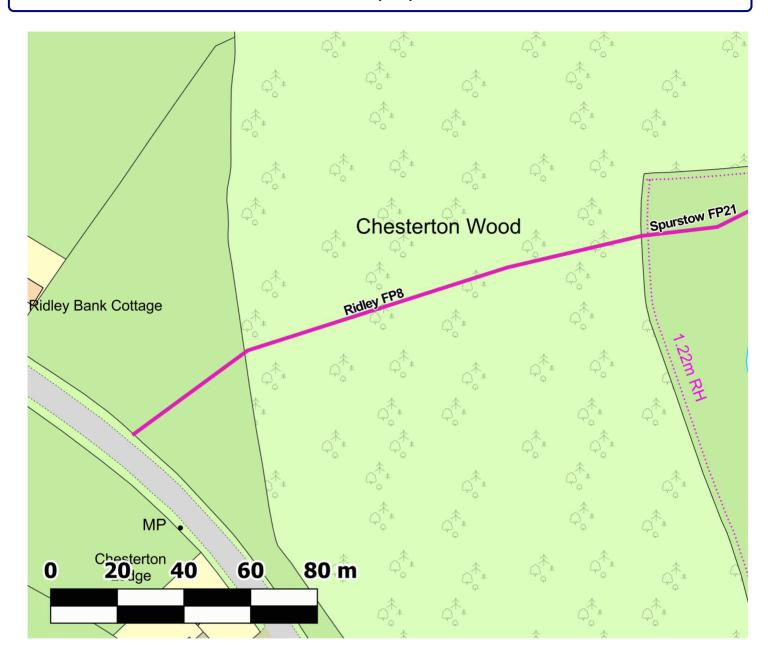
Admin Group Crewe and Nantwich

Admin AreaRidleyPath Code254/FP7StatusFootpathLength (m):278.31



Public Rights of Way, 2nd FIr, Old Bldg, Municipal Buildings, Earle Street, Crewe, Cheshire, CW1 2BJ 01270 686029

Path Map Report



Scale: 1:900

Reproduced from an Ordnance Survey map with the permission of the Controller of HMSO © Crown Copyright. 2021

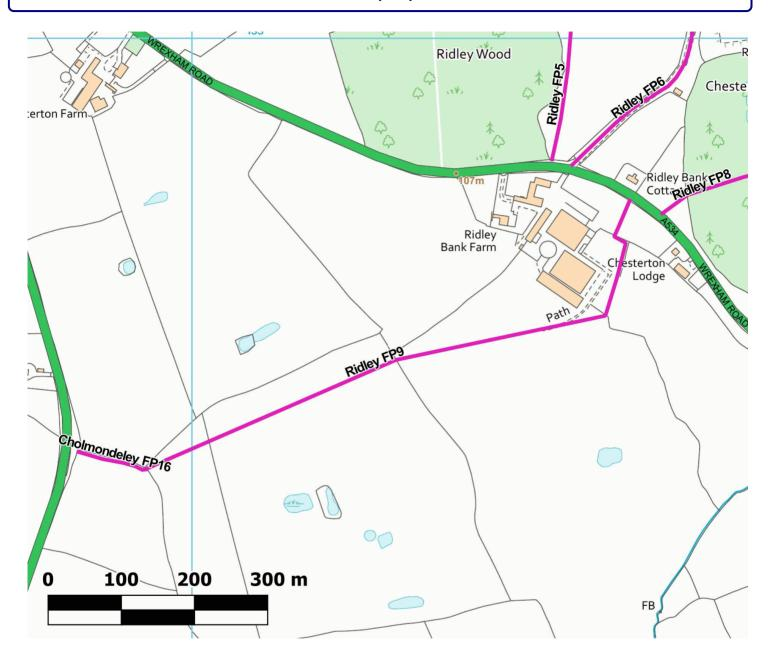
Admin Group Crewe and Nantwich

Admin AreaRidleyPath Code254/FP8StatusFootpathLength (m):165.44



Public Rights of Way, 2nd FIr, Old Bldg, Municipal Buildings, Earle Street, Crewe, Cheshire, CW1 2BJ 01270 686029

Path Map Report



Scale: 1:4,100

Reproduced from an Ordnance Survey map with the permission of the Controller of HMSO © Crown Copyright. 2021

<u>Admin Group</u> Crewe and Nantwich

Admin AreaRidleyPath Code254/FP9StatusFootpathLength (m):839.68